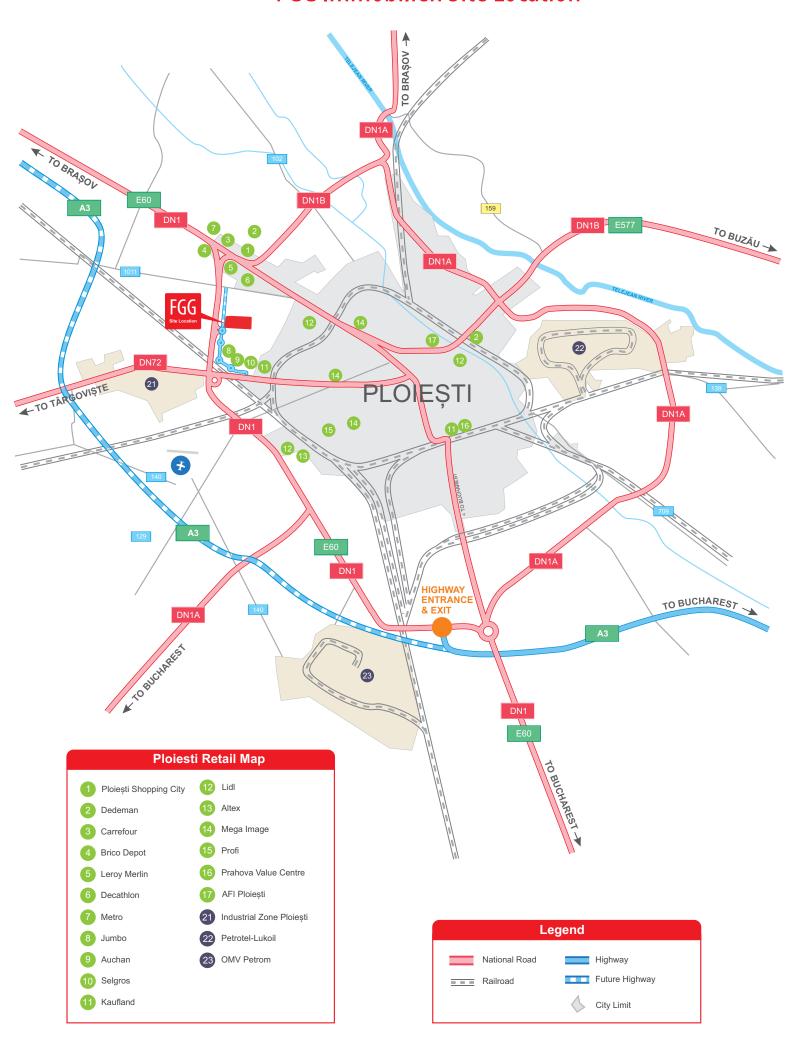
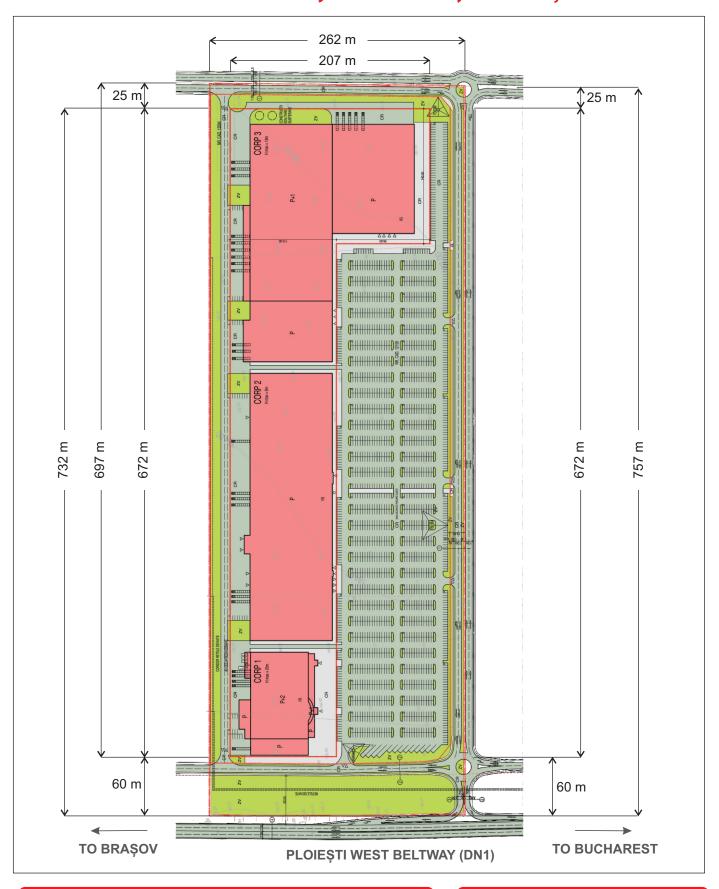


FGG Immobilien Site Location



Commercial Project in the City of Ploiești



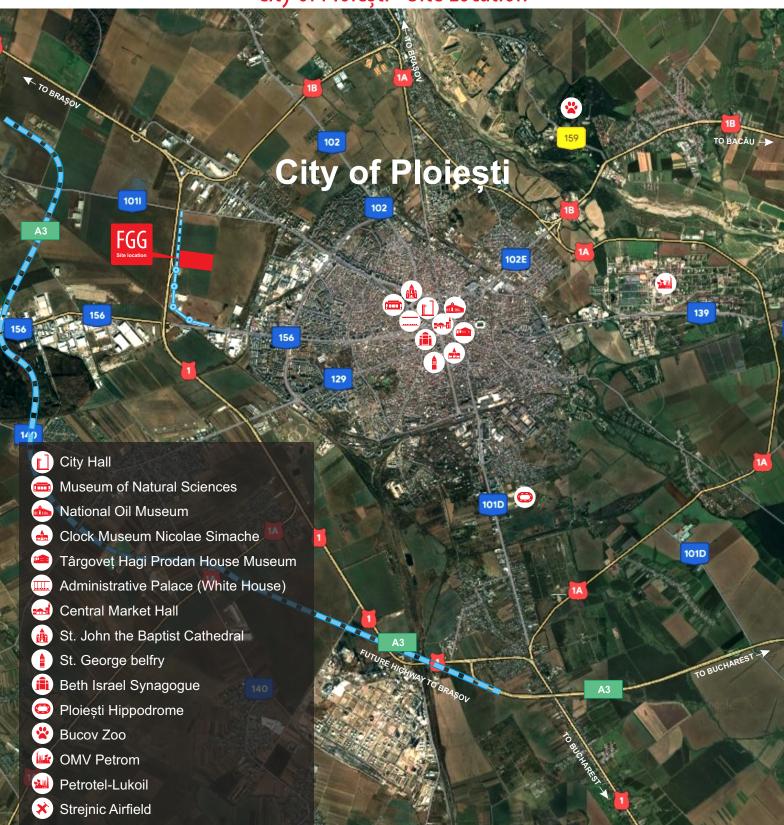
Project description:

- A proposed commercial development consisting of 3 buildings;
- Easy and comfortable acces solution to the project, direct from the western ring road (DN1), and also from the city main roads;
- Proximity to existing retail;
- · Proximity to existing residential areas;
- Land plot of 194.772 sqm;
- Commercial buildings 89.407 sqm;
- Parking areas 2240.

Plot Details:

Plot Surface: Opening to National Road Distance to Highway Distance to city 194.772 sqm 0,27 km 1,0 km 1,0 km

City of Ploiești - Site Location



Project Location:

- · In the western part of the city on the western ring road (National RoadNo 1 / DN 1);
- Direct exit to the Ploiesti western ring road, with easy access to the all important directions: Ploiesti City Center, Bucharest, International Airport, Brasov, Buzău;
- Distance to the city center 1,0 km;
- Distance to the highway Bucharest Ploiești Brașov: 1,0 km.

Distances and Population

45 km Ploiesti - Bucuresti 40 km Ploiești - Henri Coandă International Airport 62 km Ploiesti - Bucuresti (Highway) city county Ploiesti 280000 890000 București 2 mil 2,5 mil

Tel./Fax: 0040 (0) 257 210 027

